

PlanetDEM

ACCURATE AND RELIABLE GLOBAL ELEVATION DATA

TURNKEY 3D DATA SOLUTION FOR PROFESSIONALS

- ▶ One solution for your worldwide operations: Benefit from 30m and 90m elevation data covering all emerged land of the planet that provide a detailed and efficient 3D description of our environment.
- ▶ Perfect decision-making tool for all your projects: For any area of interest across the world, get high quality elevation data to make informed decisions and find intelligent solutions.


PROJECT READY ELEVATION DATA

- ▶ 100% global and ready-to-use: Power your solutions with totally enhanced, void-filled and corrected ALOS World 3D 30m data at the global scale, that ensures accurate analysis.
- ▶ Reliable data for all your applications: Access trusted data that are adapted for all civil and military applications.

SAVE TIME WITH READY-TO-USE ELEVATION DATA

- Plug-and-play data: Data are provided in standard formats adapted to any professional solutions.
- ✓ **Personalized support:** Data can be adapted on-demand, tailored to your needs.
- ✓ **Quick delivery:** FTP delivery within the day for any standard orders.







PLANETDEM ELEVATION DATA

THEY TRUST US

AIRBUS DEFENCE & SPACE

AIRNAVIGATION

cnes

esa

MetService

Sogitec

THALES

ThalesAlenia

30m (1 arc second per pixel) and 90m (3 arc second per pixel) Resolution

Global, continental, country or custom areas (cost per sq km) **Coverage options**

> **Sources** ALOS World 3D - 30m, NASADEM, PlanetDEM 30 Plus

Projection/Datum Geographic WGS84

> GeoTiff, DTED **Format**

1° x 1° tiles **Tiling structure**

> Accuracy 7m (vertical LE90 and horizontal CE90)

30m: 627 GB in GeoTiff; 454 GB in DTED2 Total dataset size

90m: 70 GB in GeoTiff; 50 GB in DTED1

Check out how users take advantage of PlanetDEM elevation data in their industry:



Defense & Intelligence





Mapping Web-mapping, mobile apps



GIS solutions Planning, Energy, Infrastructures, etc.



Media News & Weather graphics solutions



Aerospace

Flight simulation & planning, Inflight entertainment

Key user benefits

- √ Advanced quality



- ✓ Data off-the-shelf
- ✓ Full documented




mpany Space



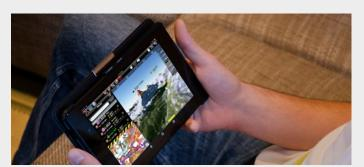
Aeronautics: Dassault Aviation



Defense: Thales Optronique



Space: ESA (European Space Agency)



Mobile app: Air Navigation Pro